### APPENDIX J

# SPEED AND RELIABILITY OPPORTUNITIES

This document provides an overview of different types of transit speed and reliability treatments, and a list of potential speed and reliability opportunities along each Stream corridor. The document also provides the estimated travel time savings that could be achieved with the potential treatments.

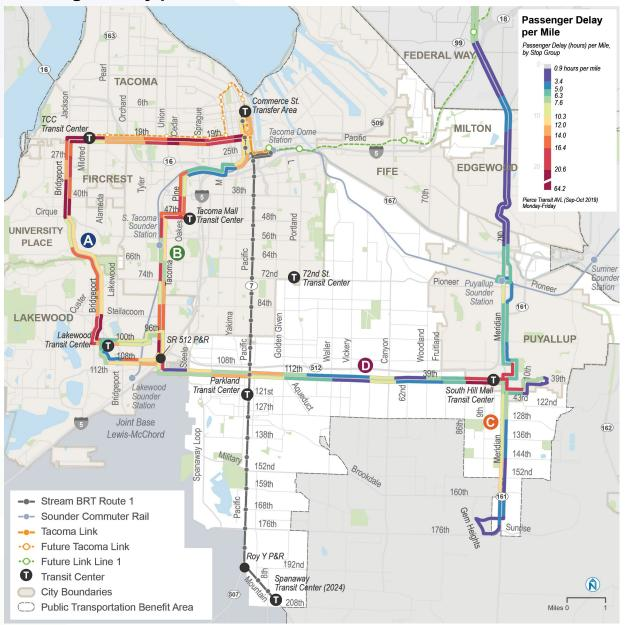


### Methodology

### Methodology

- The team analyzed passenger delay per mile and identified speed and reliability opportunities based on high-delay locations.
- This list of potential speed & reliability locations were shared with the TAC at the 11.18.21 meeting to gather initial feedback.
- The team conducted interviews with each individual jurisdiction after the November meeting to further refine the speed and reliability locations.
- The draft final locations for speed & reliability projects was shared with the TAC at the 1.20.22 meeting.
- Locations were finalized after the meeting.

### Passenger Delay per Mile



### **Speed & Reliability Project Types**

- Business Access and Transit Lanes.
- · Queue Jump.
- Queue Jump Signal.
- Transit-Only Signal.
- In-Lane stations where feasible.
- Transit Signal Priority at 50% of signals.
- Stop consolidation.

### **Business Access & Transit (BAT) Lanes**

BAT Lanes serve buses and right-turning general purpose traffic.





### **Queue Jump**

A queue jump is a short section of exclusive transit lane approaching a signalized intersection, often paired with a far-side receiving lane and/or far-side stop.



Image: Google Streetview

### **Queue Jump Signal**

A queue jump signal is a traffic signal that lets the bus cut ahead of general purpose traffic waiting at the intersection, with no farside receiving lane.



Image: NACTO

### **Transit-Only Signal**

A transit-only signal is a signal for buses only with all other movements held.



#### Image: NYC DOT

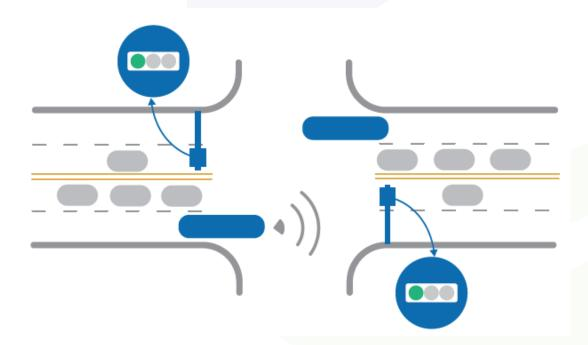
### **In-Lane Stops**

In-lane stops reduce bus delay by allowing the bus to serve the stop without pulling out of the travel lane. They can also shorten crossing distances for people walking and rolling across the street.



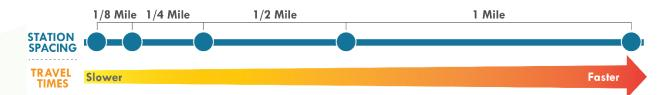
### **Transit Signal Priority**

Signals equipped with Transit Signal Priority (TSP) give buses priority movement through intersections. This may include altering timing or phasing or triggering a transit-only phase to reduce transit delay at intersections. Travel time savings for SSES corridor analysis assumed TSP would be installed at 50% of intersections on candidate corridors.



### **Stop Consolidation**

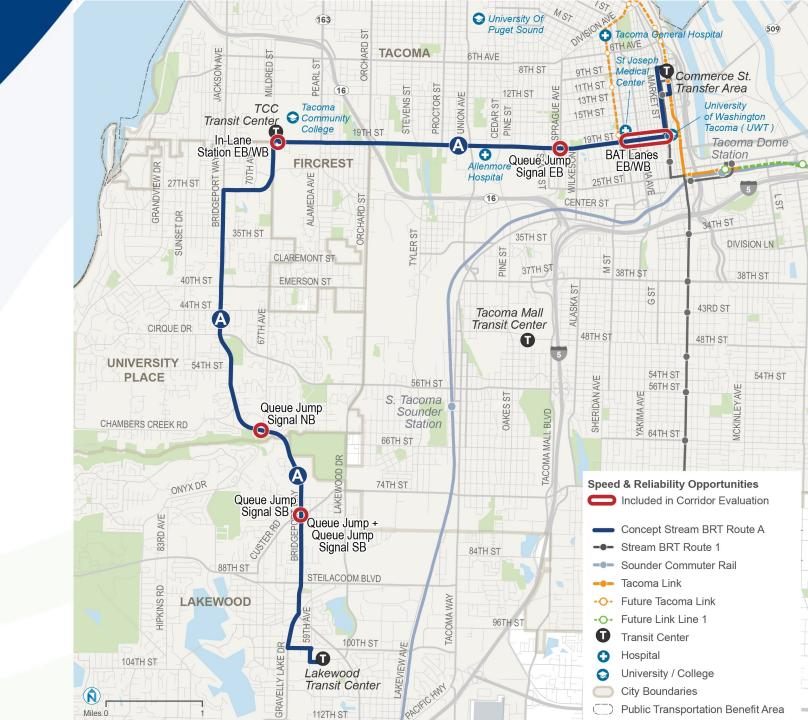
Stop consolidation removes certain stops to improve bus travel time by reducing delay resulting from dwell time, acceleration, deceleration, and merging. Stream standards target half-mile station spacing.



## Final Speed & Reliability Opportunities

The maps and tables below show the final locations that were included in the Spring 2022 Corridor Evaluation.

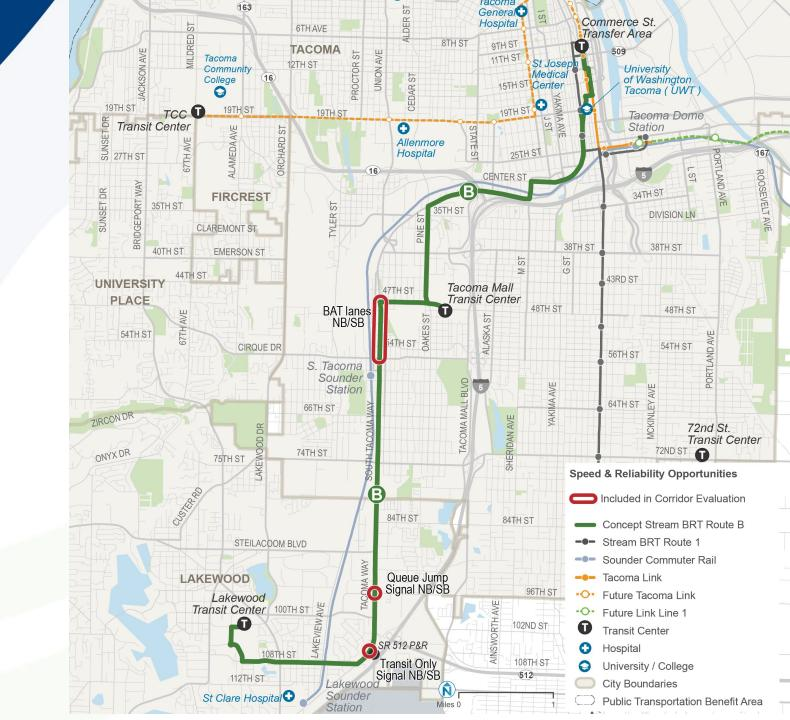
### Corridor A



### Corridor A Detail (from Downtown Tacoma to Lakewood)

Location	Direction	Opportunity	Notes/Detail	
S 19 <sup>th</sup> Street from Market Street to MLK Jr. Way	EB/WB	BAT lanes EB/WB	Volumes are very low here (note they are from 2003). T-Line does not serve this stretch (joins 19th Street at MLK Jr Way). Med-high delay from Market Street to Yakima Avenue.	
S 19th Street & S Sprague Avenue	EB	Queue Jump Signal	Medium bus delay (5/10). Would have to remove the pork chop island and tighten the curb radius.	
Tacoma Community College (TCC)	EB/WB	In-Lane Station	TCC and Fircrest support Stream stopping on S 19th Street instead of entering the transit center.	
Bridgeport Way W & 67th Avenue W	NB	Queue Jump Signal	Medium bus delay (6/10)	
Bridgeport Way W & Custer Road W	SB	Queue Jump Signal	Medium bus delay (6/10)	
Bridgeport Way W & Custer Road W	NB	Queue Jump	Medium bus delay (6/10). NB there is a right turn pocket but no receiving lane. Location would need pocket and QJ signal.	
Bridgeport Way W & Custer Road W	NB	Queue Jump Signal	Medium bus delay (6/10). NB there is a right turn pocket but no receiving lane. Location would need pocket and QJ signal.	

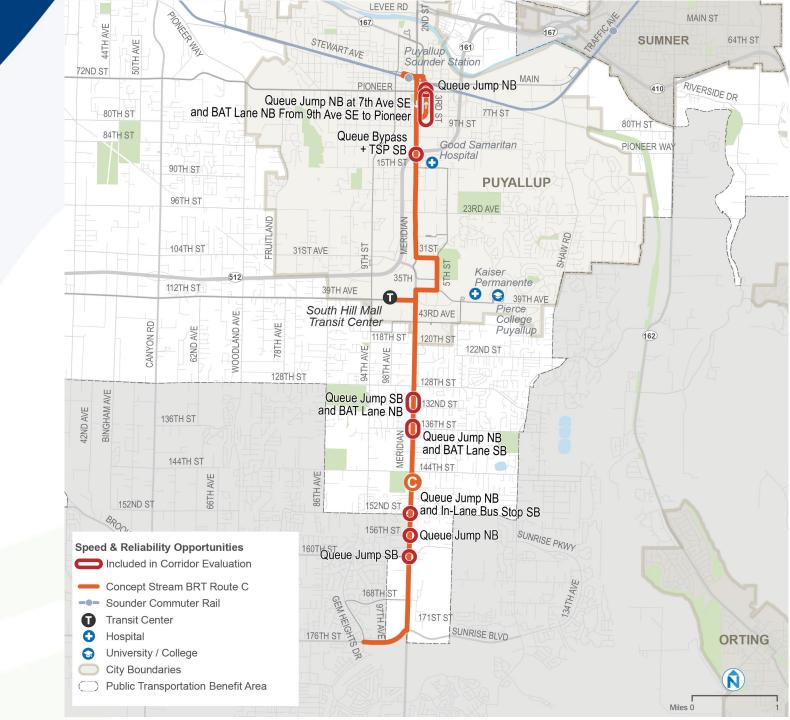
### Corridor B



### **Corridor B Detail (Downtown Tacoma to Lakewood)**

Location	Direction	Opportunity	Notes/Detail
S Tacoma Way from S 47th Street to S 56th Street	NB/SB		TAC supported this opportunity. This is a commercial corridor with desired traffic calming. High bus delay (9/10) SB.
S Tacoma Way & 96th Street SW	NB/SB	Queue Jump Signal	High bus delay (8-9/10)
SR-512 Park & Ride	NB/SB	Transit Only Signal	Add a transit only signal to help buses make the EB left turn into the P&R.

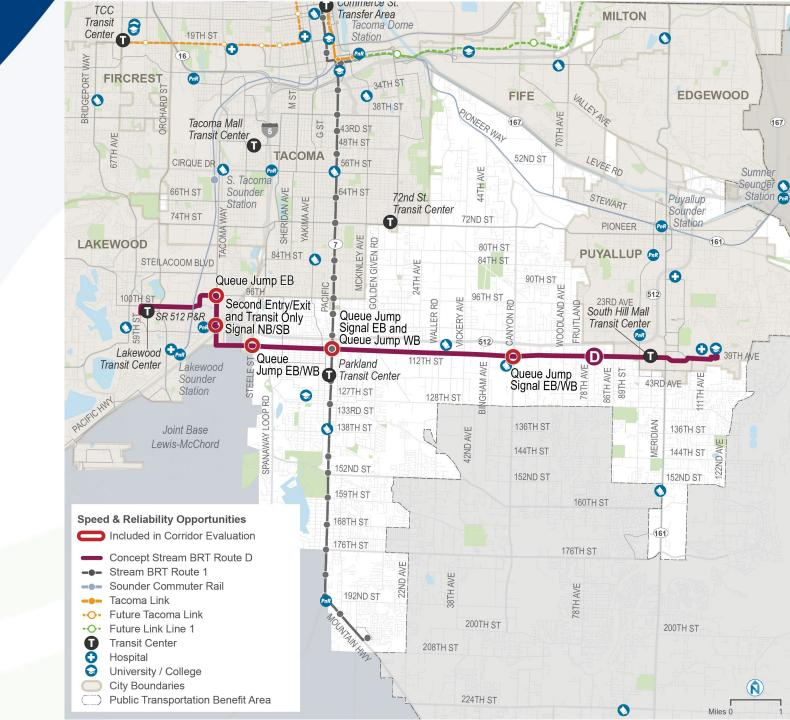
### Corridor C



### Corridor C Detail (Puyallup to Sunrise)

Location	Direction	Opportunity	Notes/Detail	
3rd Street SE and E Pioneer	NB	Queue Jump	Existing NB right turn pocket.	
3rd Street SE from 9th Avenue SE to 7th Avenue SE (Puyallup)	NB	BAT lane and queue jump at 7th Ave SE	Street is a very wide 2-lane cross section. May be able to maintain 2 through lanes and add BAT lane. Additional 500' feet of BAT lane included in total of the next row.	
3rd Street SE from 7th Avenue SE to E Pioneer (Puyallup)	NB	BAT or pro-time BAT lane	Remove parking one side to add BAT lane. Most homes in southern section of segment seem to have driveways so removing parking may not be overly contentious. Assume a pro-time lane between 7 <sup>th</sup> Avenue SE & 4 <sup>th</sup> Avenue SE, along the high school and also an existing queue jump at E Pioneer. There's a stretch where it's residential and parking removal may be challenging; this is an additional 700'. Assume 1 queue jump and 1900' of BAT lane in the 9 <sup>th</sup> Avenue SE - E Meeker station segment.	
Meridian and SR-512 on/off ramps	SB	Queue bypass + TSP [Can be coded as BAT lane]	Center left turn lane isn't needed in SB direction (no left turns allowed at intersection). Restripe to shift through lanes to the left and leave SB curb lane for bus. SB RT volumes may be high to highway on-ramp so consider bus-only and separate RT phase rather than queue jump (shared with RT). Center transit lane (700 ft, between 10th to SR-512) in the unused part of the two-way center left turn lane with a queue jump signal to help bus get into curb lane.	
Meridian from IHOP north to 132nd Street E	NB	BAT lane	Long RT-only lane (600'). Convert to BAT. 600' between 136 <sup>th</sup> Street SE & 132 <sup>nd</sup> Street SE.	
Meridian & 132nd Street E	SB	Queue jump	Short right-turn pocket to receiving lane, stop far side of 132 <sup>nd</sup> Street SE. Include in 128 <sup>th</sup> Street SE-132 <sup>nd</sup> Street SE segment. Might be limited effectiveness due to short length and likely heavy right turns, but can assume it.	
Meridian & 136th Street E	NB	Queue jump	Queue jump in existing right-turn pocket with receiving lane. Included in 144 <sup>th</sup> Street SE-136 <sup>th</sup> Street SE segment.	
Meridian & 136th Street E	SB	BAT Lane	Widen to add right-turn pocket to queue jump with existing receiving lane. Included in 132 <sup>nd</sup> Street -136 <sup>th</sup> Street SE segment. Coded as 400' BAT lane with required widening of 250'. Connects to upstream right-turn pocket. Post Office property.	
Meridian & 152nd Street E	NB	Queue jump	Right-turn pocket (short) and receiving lanes exist. Included in 156 <sup>th</sup> Street SE -152 <sup>nd</sup> Street SE segment.	
Meridian & 152nd Street E	SB	In lane stop	Close mid-block pullout south of 152 <sup>nd</sup> Street SE. Included in 144 <sup>th</sup> Street SE -152 <sup>nd</sup> Street SE segment.	
Meridian approaching 156th Street E	NB	Queue jump	Convert RT lane to long queue jump. Approx. 400' long, but RT volumes may be heavy. Would be 400' BAT lane (signage/markings only) but coded as queue jump given likely high RT volumes.	
Meridian approaching 160th Street E	SB	Queue jump	Convert RT lane to long queue jump. Approx. 400' long, but RT volumes may be heavy. Included; coded as queue jump.	

### Corridor D



### Corridor D Detail (Lakewood to South Hill Mall)

Location	Direction	Opportunity	Notes/Detail
96th Street SW at S Tacoma Way	EB	Queue Jump	Changing through/right turn lane to right turn only. Included; would be only one through lane WB.
SR-512 Park & Ride	NB/SB	Add second Entry/Exit	Highest bus delay (10/10). A second entry/exit could make the bus flow to SR-512 Park & Ride better. In the past there were two entry/exit points, but one was closed.
SR-512 Park & Ride	NB/SB	Transit Only Signal	Add a transit only signal to help buses make the WB right turn into the P&R and the EB left turn out of the P&R. This might simply control movements via adjacent signals.
112th Street S at Steele Street S	EB	Queue Jump	Should be space to accommodate via restriping.
112th Street S at Steele Street S	WB	Queue Jump	Two WB lanes starts at this intersection, so OK to add a receiving lane on the far-side.
112th Street S at Pacific Avenue S	EB	· · · · · · · · · · · · · · · · · · ·	Shorter Queue Jump for EB. Assume queue jump signal since no receiving lane; could be queue jump depending on future redevelopment of property on NW corner.
112th Street S at Pacific Avenue S	WB	Queue Jump	Shorter Queue Jump for WB.
112th Street S at Canyon Road E	EB/WB	Queue Jump Signal	High bus delay (7-8/10). Both EB and WB Queue Jump. EB Queue Jump could be short. Queue jump signal due to no receiving lanes.

### **Travel Time Savings**

The team used a spreadsheet-based model using peer experience to estimate the travel time savings from transit priority treatments.

### **Corridors Evaluated**

- A: Downtown Tacoma to Lakewood.
- A1: Extension to Sounder.
- A2: Shorter route from TCC to Lakewood.
- B: Downtown Tacoma to Lakewood.
- B1: Via 38<sup>th</sup> Street.
- B2: Via 48<sup>th</sup> Street.

# **Corridor A**







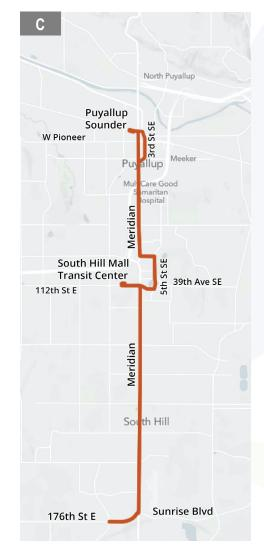


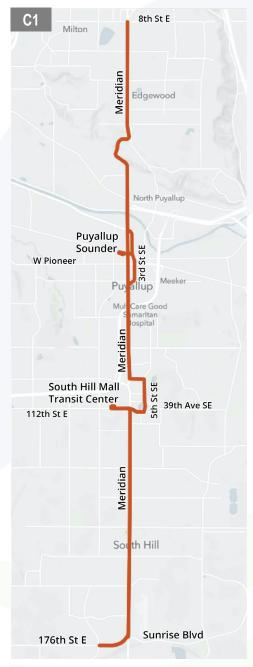


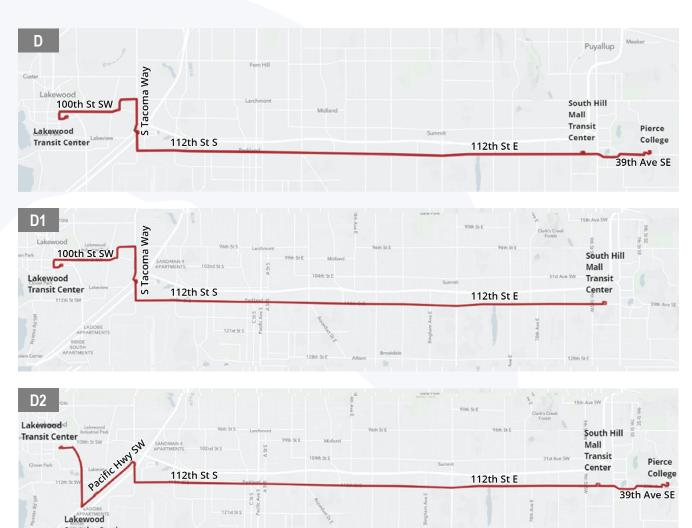




- **C**: Puyallup to Sunrise.
- C1: Edgewood to Sunrise.







- **D**: Lakewood to Pierce College.
- D1: Lakewood to South Hill Mall.
- D2: Lakewood, Lakewood Sounder, Pierce College.

### **Travel Time Savings**

Assumptions include transit priority projects from previous slides, TSP at 50% of signals, in-lane stops, and stop consolidation

Corridor	Roundtrip Travel Time (minutes)	Total Travel Time Savings (minutes)	Total Travel Time Savings
А	114	-13.7	-12.0%
A1	134	-14.4	-10.7%
A2	64	-5.9	-9.2%
В	109	-11.9	-10.9%
B1	123	-12.8	-10.4%
B2	109	-10.8	-9.9%
С	93	-11.2	-12.3%
C1	129	-14.0	-10.9%
D	124	-12.6	-10.2%
D1	92	-11.9	-13.0%
D2	126	-11.7	-9.3%

